

Click Here to upgrade



PORT-NET WORKSHOP The 26th of May 2010, Kaliningrad. WELCOME THE PORT OF KALININGRAD



Click Here to upgrade to Unlimited Pages and Expanded Features



PORT-NET WORKSHOP The 26th of May 2010, Kaliningrad. Presentation The theme: "Port of Kaliningrad – past, present, future". Speaker: Nikolay Mamenko Head of marketing and sales department of Kaliningrad branch %Rosmorport+









-Previous name – Königsberg;

-Rapid development of port stated since Pillau Strait was formed in 1510;

-Port trade in Königsberg was established since forming Hansa Union;

-Developed as multipurpose port – fish port and market, port for merchant cargoes and passengers.

-Port terminal was located into the city.









Achievements of the port:

-Ranked second largest after Gdansk in XVI century in the Baltic Sea Region,

-Construction of Königsberger Seekanal launched in 1901:

Length – 41 km, Mean depth – 6,5 m, Width – 30-40 m

Approached turnover:

- 1911 3000 vessels 3,7 Mtons

- 1944 4000 vessels 4 Mtons







-Port of Königsberg had wide net of sea passenger and cargo lines with other ports of Europe and:

Königsberg – Stetin,

Königsberg – Lubeck,

Königsberg - Copenhagen - London,

Königsberg - Amsterdam,

Königsberg - Flesenburg,

Königsberg - Kiel,

Königsberg – Hamburg,

Königsberg - Hull (UK),

Königsberg – New-York – Philadelphia – Boston


- Baltimore - Chicago (with calls to Copenhagen,

Hamburg, Bremen, port of UK).

Königsberg - Oslo (Norway),

Königsberg – Kristiansund (Norway) – Stavanger (Norvay) – Bergen (Norway).








-In 1945 – port had got new name – Kaliningrad;

-Specialty of the port of Kaliningrad stayed the same: the biggest base of fish fleet in USSR and transshipping point for cargoes from/to Europe;

-Port was closed for calls of foreign vessels up to 1991;

-Rapid development of the port started since first modernization of Kaliningrad sea canal in 1979 – 1985 and opening for foreign vessels in 1991.

-After the second modernization of canal in 2002 – 2004 turnover of the port started increase very rapidly.





Composition

- Avantport Baltiysk;
- Inner harbours at Kaliningrad;
- Terminals along 43-km long Canal;

Berthing

About 20 000 m total length;

Canal dimensions

- Halfway from the entrance: depth 10,5 m;width 80 . 180 m
- > The rest part: depth 9,0 m; width 50 m;

Throughput

- Capacity . 33 M tons;
- Cargo turnover:
- ➤ In 2007 . 15,6 M tons, in 2009 . 12,4 M tons, expected in 2010 . 15,1 M tons;
- 15 stevedoring companies handle all kind of cargoes in the port;

Other features

- > VTS-controlled m
- > Ice-free port.

Click Here to upgrade to Unlimited Pages and Expanded Features

re of Russian ports state management

Ministry of transport of Russian Federation

Federal agency of maritime and river transport

Federal state unitary enterprise "ROSMORPORT"

Federal state institution "Administration of the sea port Kaliningrad"

"ROSMORPORT" has 20 branches in every Russian ports



Click Here to upgrade to Unlimited Pages and Expanded Features







Functions of Federal State Unitar y Enterprise (FSUE) "ROSMORPORT"

Main functions of FSUE are:

"Development and maintenance of a port infrastructure;

"Navigation safety;

The organization and rendering of services for vessels and cargoes in port;

"Realization of Federal programs of development of sea transport;

"Attracting of investments in development of a port infrastructure;



ERMINAL" JSC LK COAL, COKE Territory and water area of the port of Kaliningrad

Click Here to upgrade to Unlimited Pages and Expanded Features



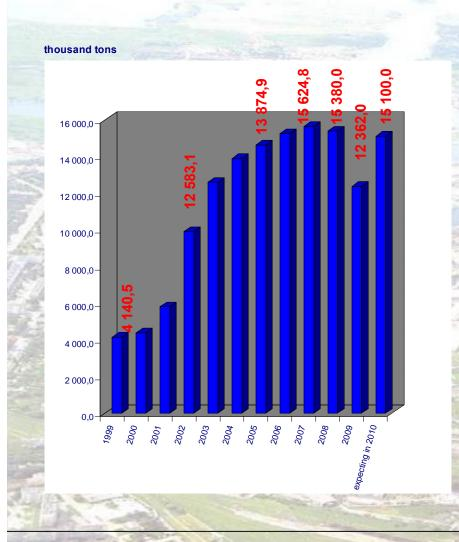


go and vessels turnover via port of Kaliningrad in 1995 - 2009

Click Here to upgrade to
Unlimited Pages and Expanded Features

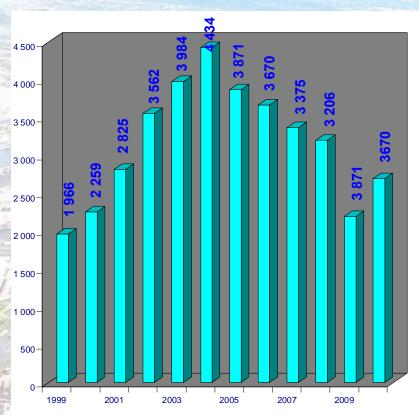
Kaliningrad





Shipcalls to the port 1995 - 2009





Comment: average tonnage of vessel called to the port:


in 2004 was 3 130 tons

in 2005 was 3 772 tons (20% more than in 2004)

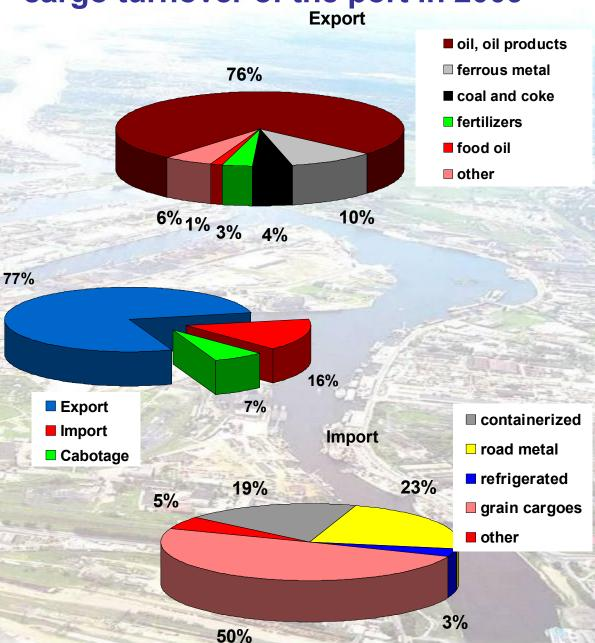
in 2006 was 4200 tons (10 % more than in 2005)

in 2007 was 4600 tons (10 % more than in 2006)

In 2009 was 5600 tons (16 % more than in 2008)



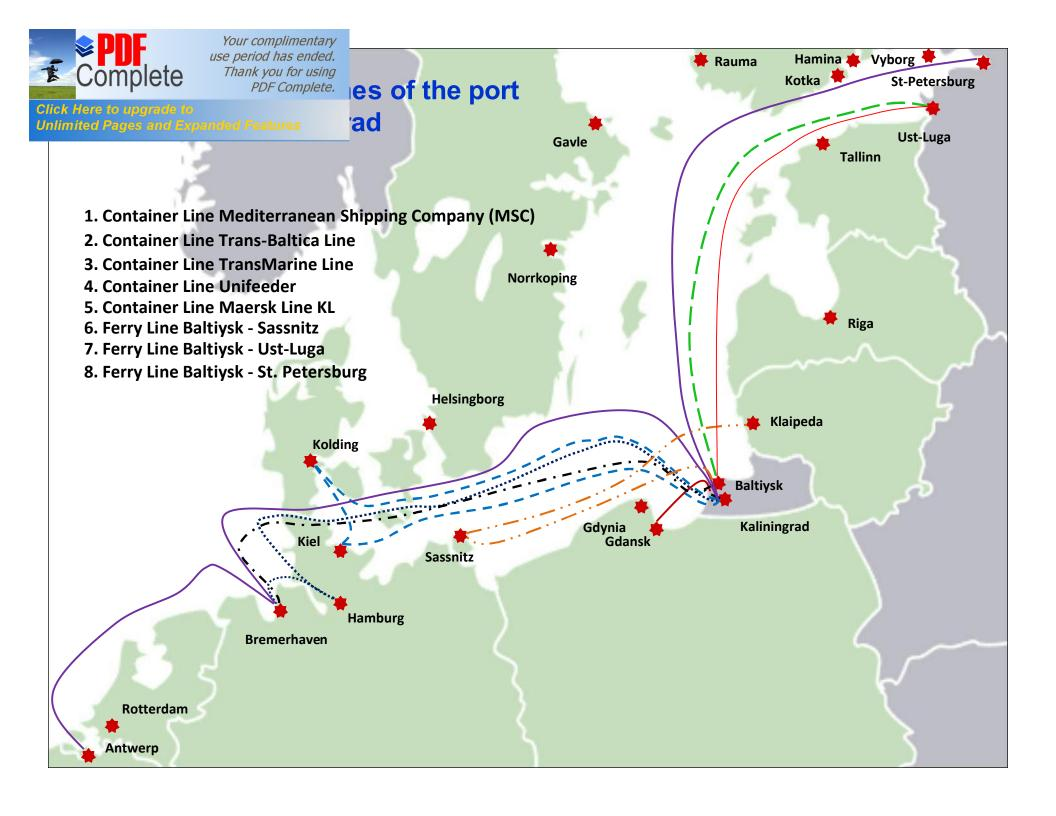
Correlation of export and import in cargo turnover of the port in 2009



Click Here to upgrade to Unlimited Pages and Expanded Features

urnover of containerized cargoes in TEU in 2003 – 2009







Your complimentary use period has ended.

Thank you for using PDF Complete. Sity port of Kaliningrad

Click Here to upgrade to Unlimited Pages and Expanded Features





Click Here to upgrade to Unlimited Pages and Expanded Features

Multipurpose terminal of

Join Stock Company «Kaliningrad sea commercial port»





Click Here to upgrade to Unlimited Pages and Expanded Fe

Multipurpose terminal of

Federal State Enterprise «Kaliningrad sea fishing port »





Click Here to upgrade to Unlimited Pages and Expanded Features Stevedoring company Koil-Kaliningradmorneft, Ltd."





Click Here to upgrade to Unlimited Pages and Expanded Features

rminal and producing factor y







Click Here to upgrade to Unlimited Pages and Expanded Features

rminal and producing factor y "Sodruzhestvo-Soya" Ltd.







Click Here to upgrade to Unlimited Pages and Expanded Features

nt of Ro -Ro and Railway ferry terminal in orport new cluster was developed in port





Click Here to upgrade to Unlimited Pages and Expanded Features

g on fer ry terminal in Baltiysk have carried out





Click Here to upgrade to
Unlimited Pages and Expanded Features

g on fer ry terminal in Baltiysk have carried out









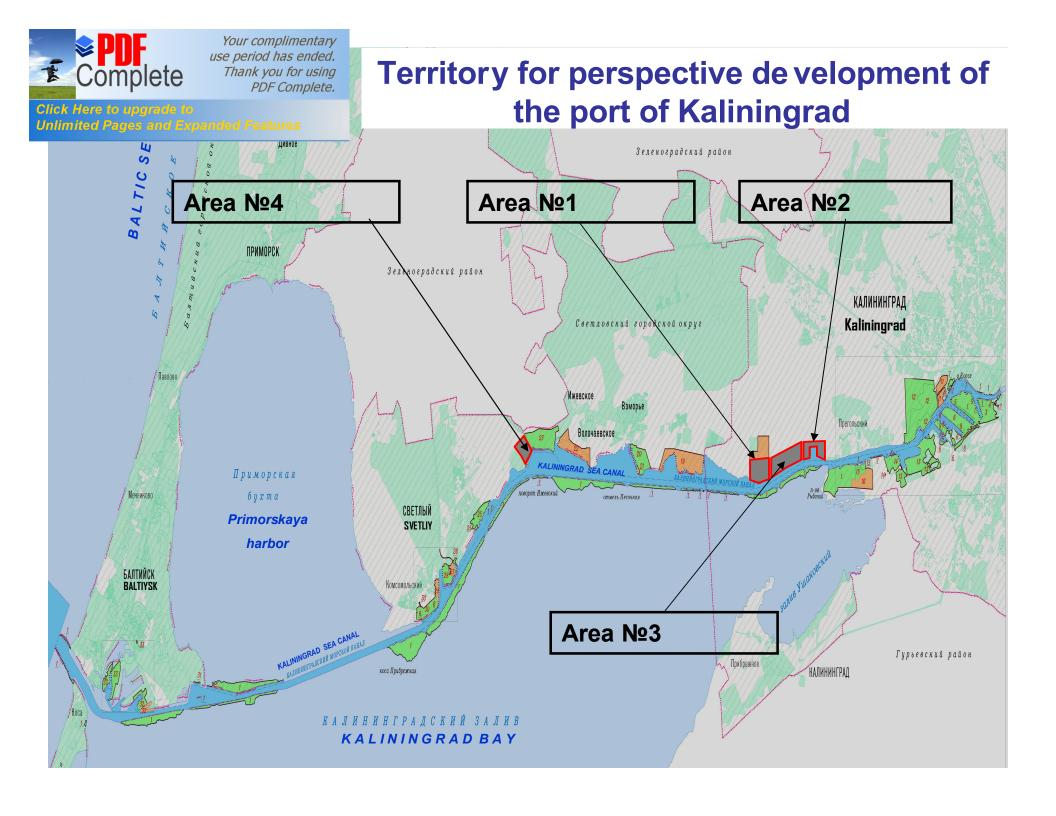
The Future of the port of Kaliningrad.

Directions of port development:

- Construction of new and modernization of acting port producing complexes.
- Cruise and ferry transshipment.
- Development of port as deep sea container hub.

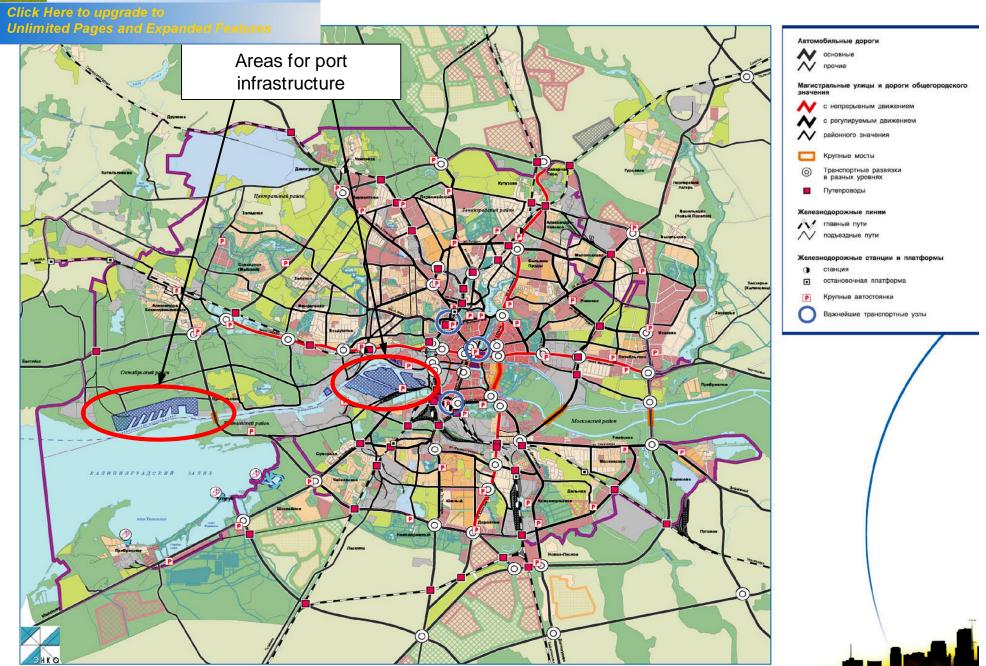








Thank you for using ansport development of Kaliningrad city till 2015.





Click Here to upgrade to Unlimited Pages and Expanded Features

Area №1 container terminal of JSC "BaltTechProm"-full developing





Area №2 Project of "Pregolskiy" port terminal





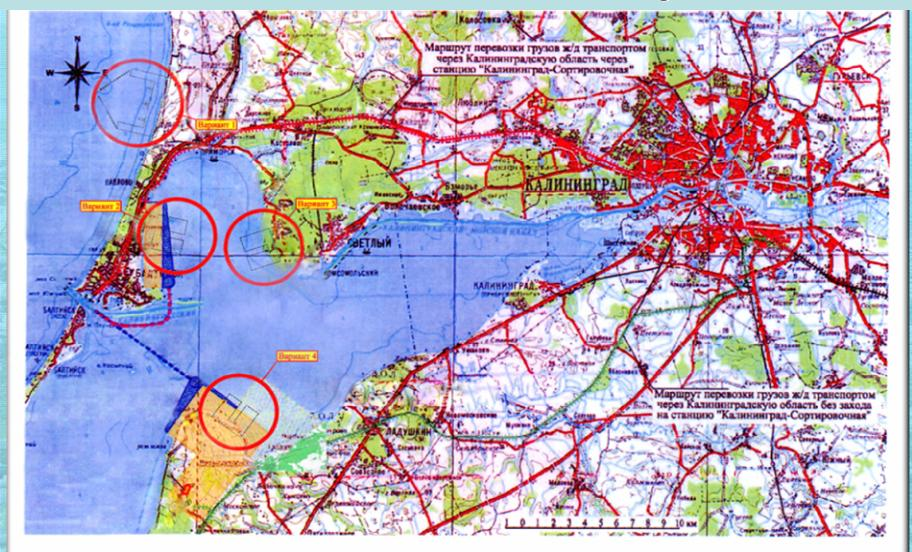


nstruction of deep se a container terminal

Click Here to upgrade to Unlimited Pages and Expanded Features

in Kaliningrad region

Variants of new harbor location in region



Click Here to upgrade to Unlimited Pages and Expanded Features

naracteristics of new hub

Characteristic	Total	Turnover of terminals			
		containers	logistical centre	General cargo	Oil
Turnover, mln. tons/year	127	65+54	1	3	4
Length of berths, km	11,51	4,03+5,08	-	1,8	0,6
Area, hectares	630	520	30	20	60
Canal-bed level, m	up to -17,0	-17,7/-14,0	-	-12,0	-15,0
Breadth of canal, m	280	280	-	-	-

